

Planning Staff: Kimberly Tyson

Applicants: Zadell Development, LLC

Request by Jeff Foster, P.E. on behalf of Zadell Development, LLC for subdivision **First Plat** review and approval of **Anfield Estates**, consisting of 11 lots on 24.7 acres, located off Beaver Creek Road (SR-1008), parcel 5491 in Cape Fear Township.

Introduction and Background

Zoning: R-1

Water System: Private On-Site

Sewer System: Private On-Site

Subject to 100 Year Flood: No special flood hazard area within the development.

General Information: The subdivision process is a four (4) step process: Concept Plan, First Plat, Construction Plan, and Final Plat. The applicant has completed the community meeting and the Concept Plan review. The minimum lot size requirement for the project is 40,000 square feet of useable area. The Planning Board has two (2) meetings in which to act on the proposal.



• The request is for First Plat review and recommendation of Anfield Estates, consisting of 11 lots on 24.7 acres, located off Beaver Creek, S.R. 1008.

Roadways: The road is to be built as a 20-foot-wide travel way with a 60-foot-wide public right-of-way and is to be state maintained.

Historical: The applicant contacted Sy Robbins, Chatham County Historical Association (CCHA). Mr. Robbins provided an email dated July 14, 2023, stating there are a number of houses along Beaver Creek Road that are of significant historical/architecture interest; don't believe this project will negatively affect these.

Schools: Notification of the proposed development was provided to the Chatham County School System. Randy Drumheller, Chatham County Schools Director of Maintenance was contacted by email dated July 11, 2023.

Community Meeting: A community meeting was held on July 26, 2023, at Chatham County Library, Pittsboro, NC. Approximately six people attended the meeting. Items/issues discussed included will fiber be brought to the area, effect on the water table, will the power be underground, who will build the shared driveway, any street lighting, can lots be recombined, and will there be a feature at the entrance.

- General Environmental Documentation: The developer submitted the General Environmental Documentation and a letter dated July 11, 2023, from North Carolina Department of Natural and Cultural Resources Natural Heritage Program (NCNHP) to Chatham County Land & Water Resources Division for review. The letter states "A query of the NCNHP database, indicates that there are records for rare species, important natural communities, natural areas, and/or conservation/managed areas within the proposed project boundary. The proximity of these records suggest that these natural heritage elements may potentially be present in the project area if suitable habitat exists." NCNHP recommends contacting the US Fish and Wildlife Services (USFWS) for guidance.
- Taylor Burton, Watershed Specialist, reviewed and approved the information submitted.





Technical Review Committee: The TRC met September 13, 2023, to review the First Plat submittal. The representatives Mr. Jeff Foster P.E., Clay Matthews, P.E., and Kyler Zadell were present. Discussion included if the applicant has received anything from US Army Corps on the wetlands, location of the mail kiosk, and Environmental Health stated most of the septic systems will require NCDEQ approval.



Septic: A soils report and map was submitted to James Tiger, Chatham County Environmental Health Supervisor II, for review. Mr. Tiger stated, "We cannot comment the available space for configuration for state permitted systems. Planning will have to rely on your experience and expertise for the proposed subdivision."



Water: Individual wells



Road Name: The road names Anfield Road has been approved by Chatham County Emergency Operations Office as acceptable for submittal to the Board of Commissioners for approval.

- Water Features: Rhiannon Graham with Terracon Consultants, Inc. submitted the Riparian Buffer review application along with a riparian buffer map to Drew Blake, Asst. Director Watershed Protection Dept. Drew Blake and Rhiannon Graham completed an on-site riparian buffer review on July 17, 2023, to verify the consultant's findings. The consultant previously visited the site October 31, 2022, and identified one (1) ephemeral stream. On February 10, 2023, Drew Blake Asst. Director Watershed Protection Dept. and Taylor Burton, Senior Watershed Specialist issued a confirmation letter of the findings. The July 24, 2023, confirmation letter stated two (2) intermittent streams, three (3) potential wetlands, and one (1) ephemeral stream. A 30-ft buffer from top of bank landward on both sides of the feature for all ephemeral streams, a 50-ft buffer will be required beginning at the flagged boundary and proceeding landward on all wetlands, and a 50-ft buffer from top of bank landward on both sides of the feature for all intermittent streams. The Jurisdictional Determination (JD) request has been submitted to the Army Corp of Engineers and is currently being processed. The JD will be required at construction plan submittal.
- Stormwater and Erosion Control: There is one proposed stormwater device. As part of the stormwater permitting process additional information will be provided to the Watershed Protection Department during the permitting process. A Stormwater Permit and Sedimentation & Erosion Control Permit will be obtained from the Chatham County Watershed Protection Department prior to Construction Plan submittal. No land disturbing activity can commence on the property prior to obtaining Construction Plan approval.











Site Visit


• Site visits were scheduled for September 19, 2023, and September 20, 2023, for Planning Department staff and various board members to attend. Clay Matthews and Kyler Zadell were present to walk the property with staff and Board members and discuss the project.




Site Visit








Site Visit







PLAN ELEMENTS



Economic Development



Land Use



Housing



Health



Agriculture



Natural Resources



Resiliency



Parks and Recreation



Transportation



Utilities and Public Services



Comprehensive Plan Evaluation

Plan Chatham Evaluation

Plan Chatham was adopted by the Board of Commissioners in November 2017 and is a comprehensive plan that provides strategic direction to address the most pressing needs in the county. These properties are located in an area of the county identified as Rural on the Future Land Use and Conservation Plan Map. The description for rural includes low-density, single-family homes on large lots, agriculture, homebased & small-scale businesses, regional greenway trails, and conservation easements.

The proposed conventional subdivision meets the adopted riparian buffer and stormwater control standards of the county. The developer also contacted the NC Natural Heritage Program to review their database for any rare species, important natural communities, natural areas, or conservation/managed areas within the project boundary and none were identified in their records. It should be noted that Plan Chatham is not intended to be used as a regulatory tool but is a policy document. When reviewing subdivision applications, the boards can use the plan as a tool to identify future regulatory changes.

Planning Staff Recommendation

The Planning Department recommends granting approval of the road names Anfield Road and granting approval of the First Plat for **Anfield Estates** with the following conditions:

- 1. Approval of the First Plat shall be valid for a period of twelve (12) months following the date of approval by the Board of Commissioners and the Construction Plan approval shall be valid for a period of twenty-four (24) months from the date of approval by the Technical Review Committee or Board of Commissioners.
- 2. Final Plat shall provide the location of the mail kiosk.