



Chimney




Exterior. Log corner where board and batten siding has deteriorated. This is to left of chimney.



View of chimney from east end.



Deteriorated sill in shed addition section.



Interior of shed addition.



Shed addition. Looks like they built to accommodate the large boulder.



South-southeast side elevation.



United States Department of the Interior



FISH AND WILDLIFE SERVICE

Raleigh Field Office P.O. Box 33726 Raleigh, NC 27636-3726

Date: 1/16/18

Self-Certification Letter

Project Name	Ryan's	Crossing
· ·		

Dear Applicant:

Thank you for using the U.S. Fish and Wildlife Service (Service) Raleigh Ecological Services online project review process. By printing this letter in conjunction with your project review package, you are certifying that you have completed the online project review process for the project named above in accordance with all instructions provided, using the best available information to reach your conclusions. This letter, and the enclosed project review package, completes the review of your project in accordance with the Endangered Species Act of 1973 (16 U.S.C. 1531-1544, 87 Stat. 884), as amended (ESA), and the Bald and Golden Eagle Protection Act (16 U.S.C. 668-668c, 54 Stat. 250), as amended (Eagle Act). This letter also provides information for your project review under the National Environmental Policy Act of 1969 (P.L. 91-190, 42 U.S.C. 4321-4347, 83 Stat. 852), as amended. A copy of this letter and the project review package must be submitted to this office for this certification to be valid. This letter and the project review package will be maintained in our records.

The species conclusions table in the enclosed project review package summarizes your ESA and Eagle Act conclusions. Based on your analysis, mark all the determinations that apply:

√	"no effect" determinations for proposed/listed species and/or proposed/designated critical habitat; and/or
√	"may affect, not likely to adversely affect" determinations for proposed/listed species and/or proposed/designated critical habitat; and/or
	"may affect, likely to adversely affect" determination for the Northern long- eared bat (Myotis septentrionalis) and relying on the findings of the January 5, 2016, Programmatic Biological Opinion for the Final 4(d) Rule on the Northern long-eared bat;
\checkmark	"no Eagle Act permit required" determinations for eagles.

Applicant Page 2

We certify that use of the online project review process in strict accordance with the instructions provided as documented in the enclosed project review package results in reaching the appropriate determinations. Therefore, we concur with the "no effect" or "not likely to adversely affect" determinations for proposed and listed species and proposed and designated critical habitat; the "may affect" determination for Northern long-eared bat; and/or the "no Eagle Act permit required" determinations for eagles. Additional coordination with this office is not needed. Candidate species are not legally protected pursuant to the ESA. However, the Service encourages consideration of these species by avoiding adverse impacts to them. Please contact this office for additional coordination if your project action area contains candidate species. Should project plans change or if additional information on the distribution of proposed or listed species, proposed or designated critical habitat, or bald eagles becomes available, this determination may be reconsidered. This certification letter is valid for 1 year. Information about the online project review process including instructions, species information, and other information regarding project reviews within North Carolina is available at our website http://www.fws.gov/raleigh/pp.html. If you have any questions, you can write to us at Raleigh@fws.gov or please contact Leigh Mann of this office at 919-856-4520, ext. 10.

Sincerely,

/s/Pete Benjamin

Pete Benjamin Field Supervisor Raleigh Ecological Services

Enclosures - project review package

Species Conclusions Table

Project Name: Ryan's Crossing (Manns Chapel)

Date: 1/16/18

Species / Resource Name	Conclusion	ESA Section 7 / Eagle Act Determination	Notes / Documentation
Picoides borealis	No Suitable Habitat Present	No Effect	Habitat assessment indicates no potential habitat present
Notropis mekistocholas	No Suitable Habitat Present	No Effect	Habitat assessment indicates no potential habitat present
Ptilimnium nodosum	No Suitable Habitat Present	No Effect	Habitat assessment indicates no potential habitat present
Critical Habitat	No Critical Habitat Present	No Effect	Per Environmental Conservation Online System (1/16/18)
Bald Eagle	Unlikely to Disturb Nesting Bald Eagles	No Effect	Per NHP Search (1/16/18)
Northern long-eared bat	Suitable Habitat Present	May Affect	Relying upon the findings of the 1/5/2016 Programmatic Biological Opinion for Final 4(d) Rule on the Northem Long-Eared Bat and Activities Excepted from Take Prohibitions to fuffil our project-specific section 7 responsibilities.

Acknowledgement: I agree that the above information about my proposed project is true. I used all of the provided resources to make an informed decision about impacts in the immediate and surrounding areas.

Signature /Title

Environmental Scientist | 116

Date

IPaC: Resources Page 1 of 11

IPaC Information for Planning and Consultation u.s. Fish & Wildlife Service

IPaC resource list

This report is an automatically generated list of species and other resources such as critical habitat (collectively referred to as trust resources) under the U.S. Fish and Wildlife Service's (USFWS) jurisdiction that are known or expected to be on or near the project area referenced below. The list may also include trust resources that occur outside of the project area, but that could potentially be directly or indirectly affected by activities in the project area. However, determining the likelihood and extent of effects a project may have on trust resources typically requires gathering additional sitespecific (e.g., vegetation/species surveys) and project-specific (e.g., magnitude and timing of proposed activities) information.

Below is a summary of the project information you provided and contact information for the USFWS office(s) with jurisdiction in the defined project area. Please read the introduction to each section that follows (Endangered Species, Migratory Birds, USFWS Facilities, and NWI Wetlands) for additional CONSULT information applicable to the trust resources addressed in that section.

Project information

NAME

Ryan's Crossing

LOCATION

Chatham County, North Carolina



DESCRIPTION

The

Ryan's Crossing proposed development is located in Chatham County, NC on Manns Chapel Road. This development will be constructed as a residential subdivision with approximately 60 lots.

Local office

Raleigh Ecological Services Field Office

IPaC: Resources Page 2 of 11

NOT FOR CONSULTATION

(919) 856-4520 (919) 856-4556

MAILING ADDRESS
Post Office Box 33726
Raleigh, NC 27636-3726

PHYSICAL ADDRESS 551 Pylon Drive, Suite F Raleigh, NC 27606-1487 IPaC: Resources Page 3 of 11

Endangered species

This resource list is for informational purposes only and does not constitute an analysis of project level impacts.

The primary information used to generate this list is the known or expected range of each species. Additional areas of influence (AOI) for species are also considered. An AOI includes areas outside of the species range if the species could be indirectly affected by activities in that area (e.g., placing a dam upstream of a fish population, even if that fish does not occur at the dam site, may indirectly impact the species by reducing or eliminating water flow downstream). Because species can move, and site conditions can change, the species on this list are not guaranteed to be found on or near the project area. To fully determine any potential effects to species, additional site-specific and project-specific information is often required.

Section 7 of the Endangered Species Act **requires** Federal agencies to "request of the Secretary information whether any species which is listed or proposed to be listed may be present in the area of such proposed action" for any project that is conducted, permitted, funded, or licensed by any Federal agency. A letter from the local office and a species list which fulfills this requirement can **only** be obtained by requesting an official species list from either the Regulatory Review section in IPaC (see directions below) or from the local field office directly.

For project evaluations that require USFWS concurrence/review, please return to the IPaC website and request an official species list by doing the following:

- 1. Log in to IPaC.
- 2. Go to your My Projects list.
- 3. Click PROJECT HOME for this project
- 4. Click REQUEST SPECIES LIST.

Listed species

¹ are managed by the Ecological Services Program of the U.S. Fish and Wildlife Service.

 Species listed under the <u>Endangered Species Act</u> are threatened or endangered; IPaC also shows species that are candidates, or proposed, for listing. See the <u>listing status page</u> for more information.

The following species are potentially affected by activities in this location:

Birds

NAME STATUS

Red-cockaded Woodpecker Picoides borealis

No critical habitat has been designated for this species.

https://ecos.fws.gov/ecp/species/7614

Endangered

IPaC: Resources Page 4 of 11

Fishes

NAME **STATUS**

Cape Fear Shiner Notropis mekistocholas

Endangered

There is final critical habitat for this species. Your location is outside the critical habitat.

https://ecos.fws.gov/ecp/species/6063

Flowering Plants

NAME **STATUS**

Harperella Ptilimnium nodosum

Endangered

No critical habitat has been designated for this species. https://ecos.fws.gov/ecp/species/3739

Critical habitats

Potential effects to critical habitat(s) in this location must be analyzed along with the endangered species themselves.

CON! THERE ARE NO CRITICAL HABITATS AT THIS LOCATION.

Migratory birds

Certain birds are protected under the Migratory Bird Treaty Act

¹ and the Bald and Golden Eagle Protection Act².

Any person or organization who plans or conducts activities that may result in impacts to migratory birds, eagles, and their habitats should follow appropriate regulations and consider implementing appropriate conservation measures, as described below.

- 1. The Migratory Birds Treaty Act of 1918.
- 2. The Bald and Golden Eagle Protection Act of 1940.

Additional information can be found using the following links:

- Birds of Conservation Concern http://www.fws.gov/birds/management/managed-species/ birds-of-conservation-concern.php
- Measures for avoiding and minimizing impacts to birds http://www.fws.gov/birds/management/project-assessment-tools-and-guidance/ conservation-measures.php
- Nationwide conservation measures for birds http://www.fws.gov/migratorybirds/pdf/management/nationwidestandardconservationmeasures.pdf

IPaC: Resources Page 5 of 11

The birds listed below are birds of particular concern either because they occur on the <u>USFWS Birds of Conservation Concern</u> (BCC) list or warrant special attention in your project location. To learn more about the levels of concern for birds on your list and how this list is generated, see the FAQ <u>below</u>. This is not a list of every bird you may find in this location, nor a guarantee that every bird on this list will be found in your project area. To see maps of where birders and the general public have sighted birds in and around your project area, visit E-bird tools such as the <u>E-bird data mapping tool</u> (search for the name of a bird on your list to see specific locations where that bird has been reported to occur within your project area over a certain timeframe) and the <u>E-bird Explore Data Tool</u> (perform a query to see a list of all birds sighted in your county or region and within a certain timeframe). For projects that occur off the Atlantic Coast, additional maps and models detailing the relative occurrence and abundance of bird species on your list are available. Links to additional information about Atlantic Coast birds, and other important information about your migratory bird list can be found <u>below</u>.

For guidance on when to schedule activities or implement avoidance and minimization measures to reduce impacts to migratory birds on your list, click on the PROBABILITY OF PRESENCE SUMMARY at the top of your list to see when these birds are most likely to be present and breeding in your project area.

NAME

BREEDING SEASON (IF A BREEDING SEASON IS INDICATED FOR A BIRD ON YOUR LIST, THE BIRD MAY BREED IN YOUR PROJECT AREA SOMETIME WITHIN THE TIMEFRAME SPECIFIED, WHICH IS A VERY LIBERAL ESTIMATE OF THE DATES INSIDE WHICH THE BIRD BREEDS ACROSS ITS ENTIRE RANGE. "BREEDS ELSEWHERE" INDICATES THAT THE BIRD DOES NOT LIKELY BREED IN YOUR PROJECT AREA.)

Bachman's Sparrow Aimophila aestivalis

This is a Bird of Conservation Concern (BCC) throughout its range in the continental USA and Alaska.

https://ecos.fws.gov/ecp/species/6177

Breeds May 1 to Sep 30

Bald Eagle Haliaeetus leucocephalus

This is not a Bird of Conservation Concern (BCC) in this area, but warrants attention because of the Eagle Act or for potential susceptibilities in offshore areas from certain types of development or activities.

https://ecos.fws.gov/ecp/species/1626

Breeds Sep 1 to Jul 31

Blue-winged Warbler Vermivora pinus

This is a Bird of Conservation Concern (BCC) only in particular Bird Conservation Regions (BCRs) in the continental USA

Breeds May 1 to Jun 30